

Led by:



With funding provided by:








Infrastructure Canada





Zoom

https://us06web.zoom.us/j/89130687283

Meeting ID: 891 3068 7283



Agenda

Hybrid Event

1:00-1:25 – Welcome, CSN, CLIMAtlantic

1:25-1:55 – Rex Holwell, *SmartICE*

1:55-2:25 – Victoria Fernandez, *Halifax Regional Municipality*

2:25-2:55 – Marcel Vienneau and Clément Mousset, *Association Francophone des Municipalités du Nouveau-Brunswick*

2:55-3:15 – Joshua Welch, Evergreen, AI for the Resilient City

3:15-3:25 – Wrap-up and Close

3:25-3:35 - Break

3:35-4:00 – Virtual and In-person separate activities

Floor Presentations (in-person only)

Virtual networking (virtual only)

4:00-5:00 – Facilitated networking (in-person only)







The Community Solutions Network is a program led by Evergreen in partnership with Open North. Our team works with communities to build capacity and improve the lives of residents using data and connected technology approaches.

We deliver advisory services, workshops, and online resources that focus on key areas such as climate resilience, data governance, inclusive public space, technology procurement, and public engagement.

Project lead:

Lead technical partner:

With funding provided by:











WHAT WE DO:

- We make information about smart cities issues and approaches available and accessible to everyone.
 - Provide personalized advice; and
 - Share knowledge, lessons learned and best practices across Canada and around the world. (ex. security, data, governance, procurement, public engagement)



- We help communities talk to the right people and find the right partners.
 - Engage communities and stakeholders from all sectors through new and existing networks; and
 - Facilitate connections and partnerships between and among communities and stakeholders.

HOW CREATE IMPACT

IN COMMUNITIES



Advisory Service

Personalized data and technology related guidance and support to help municipal staff and Indigenous communities navigate the smart cities landscape.



New Partnerships

Help communities talk to the right people and find the right partners.



Knowledge-sharing

Make information about smart cities issues and approaches available and accessible to everyone. Including the Community Solutions Portal, Canada's largest, curated, online collection of smart cities resources.



Match Making

Actively facilitate productive connections between stakeholders and communities.



Building Awareness

Build awareness of and stimulate broad discussion on complex emerging smart cities issues.



Creating Networks

Create and maintain open platforms and lasting relationships where stakeholders and communities can actively engage with each other.

HOW CREATE IMPACT **IN COMMUNITIES**

EVERGREEN COMMUNITY SOLUTIONS ACROSS CANADA (2019-2022)





525+
MUNICIPALITIES &

INDIGENOUS COMMUNITIES

450+

PARTNERSHIPS & STAKEHOLDER ENGAGEMENTS

3,500+

225K+

ONLINE ENGAGEMENTS (SOCIAL MEDIA, NEWSLETTER, etc.)

INNOVATION WORKSHOPS

This series of hybrid regional events bring together municipalities, Indigenous communities, municipal networks, academics, and subject-matter experts to connect, share, and ask questions around how to best use data, tools and processes to advance action on emerging issues around climate adaptation, resilience and smart cities.

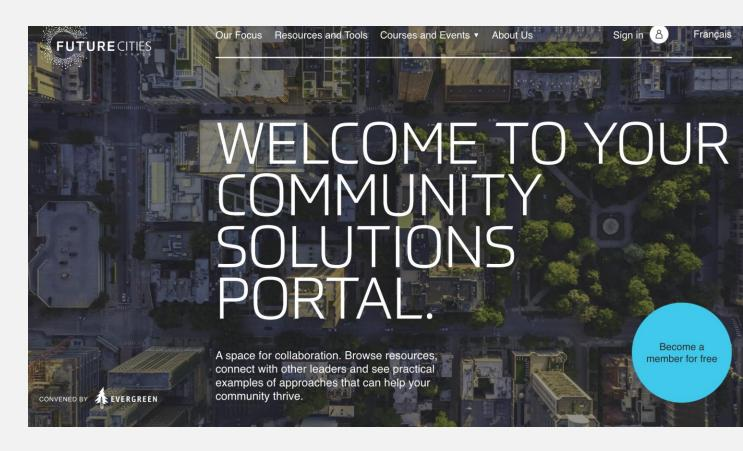




COMMUNITY SOLUTIONS PORTAL

The Community Solutions Portal is Canada's digital hub of resources for communities of all sizes. On the Community Solutions Portal you can access the latest research briefs, toolkits, and other practical examples of approaches that can help your community thrive.

communitysolutionsnetwork.ca



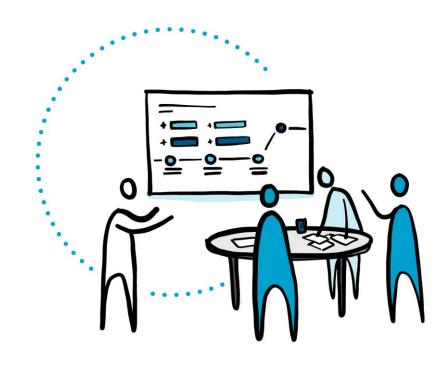


COMMUNITY SOLUTIONS ADVISORY SERVICE

Evergreen's lead technical partner
Open North, provides advisory services and a
Community of Practice to support municipalities
and Indigenous communities in the digital
transformation space.

As part of the Community Solutions Network's advisory services, Open North is offering data governance assessments to municipalities and communities across Canada. There is no cost to participate!

Contact communitysolutions@evergreen.ca







THE FUTURE FIX PODCAST

The Future Fix: Solutions for Communities Across Canada is a collaboration between Evergreen and Spacing. The podcast explores how data and tech are transforming communities across Canada. Each episode delves into an idea or innovation that seeks to address a community challenge – from disaster mitigation to broadband access to public transportation in the suburbs.



PRACTITIONER'S TOOLKITS

The Community Solutions Network toolkits provide accessible and practical knowledge sharing tools to develop innovation capacity and help communities across Canada with their smart city projects. The series of toolkits is designed to assist municipal staff and community and Indigenous leaders across Canada on specific topics such as community broadband, public engagement and community resilience.



The Evergreen Conference October 16, 2023

"Public places make our cities. Amid growing social isolation, disparity, and climate change, public places are an essential service. At their best, they are magnetic, green and inclusive spaces and neighborhood hubs that connect people to nature and each other, creating a sense of belonging and a reprieve from the hustle and bustle of city life.

The Evergreen Conference is a space for us to dream big, to imagine what our cities can be and to make the case for place across Canada."



Register for virtual sessions >>



- Jen Angel, CEO of Evergreen

Canada's largest curated collection of smart city resources: communitysolutionsnetwork.ca

For the latest news and resources follow us on Twitter and LinkedIn: @EvergreenCanada

Contact us!

Zoya Sodhi
Senior Program Manager
Evergreen
zsodhi@evergreen.ca

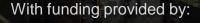
Juan Rueda


Program Manager Evergreen jrueda@evergreen.ca

Project lead:



Lead technical partner:







Infrastructure Canada



Tools and Resources

Janelle Frail

Engagement + Operations Manager



Team Overview | Vue d'ensemble de l'équipe

CORE TEAM | ÉQUIPE CENTRALE



PROVINCIAL SPECIALISTS | SPÉCIALISTES PROVINCIAUX

Willa Neilsen

Labrador Specialist |

Spécialiste du Labrador

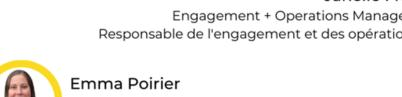


Sabine Dietz, PHD Executive Director | Directrice exécutive



Engagement + Operations Manager Responsable de l'engagement et des opérations









Science & Adaptation Specialist | Spécialiste de la science et de l'adaptation



Eva Thorpe Communications Lead | Responsable des communications



Emily Kennedy Climate Change Adaptation Coordinator | Coordinatrice de l'adaptation aux changements climatiques

Stephanie Arnold Strategy + Programs Manager, Prince Edward Island Specialist | Responsable, stratégie et programmes, Spécialiste de l'Île-du-Prince-Édouard

Sepehr Khosravi Newfoundland Specialist | Spécialiste de Terre-Neuve



Anna Jamieson



Heather Harris



Kate DesRoches



Jenna Miller New Brunswick Specialist | Spécialiste du Nouveau-Brunswick



Nova Scotia Specialist | Spécialiste de la Nouvelle-Écosse

Climate Services Interns | Stagiaire en services climatiques



- Monthly Newsletter
- Website https://climatlantic.ca
- Social media
 - Instagram
 - LinkedIn
 - Facebook

- Bulletin d'information mensual
- Site web

https://climatlantic.ca/fr/

- Médias sociaux
 - Instagram
 - LinkedIn
 - Facebook





NETWORKING MAP



Strengthening Atlantic Canada's ability to respond and adapt to a changing climate.

Use this map to find and connect with individuals and organizations working on climate adaptation.

How to use this map:

Click on Filter to search and filter by Keyword, Location, or Sector.

Click on Display list view to view and search for information.

Zoom in on the map to clearly showcase the extent of map pins. In highly populated areas it is common for map pins to be located in very close proximity to one another as some individuals and organizations may be neighbours or work out of the same building.

Click a pin on the map for information about the individual or organization that the pin represents.

ADD MY PIN















CARTE DE RÉSEAUTAGE



Renforcer la capacité de l'Atlantique canadien à réagir et à s'adapter au changement climatique

Utilisez cette carte pour retrouver et vous connecter à des individus et organisations travaillant dans le domaine d'adaptation climatique.

Comment utiliser cette carte:

Cliquez sur Filtre pour effectuer une recherche et filtrer par mot clé, lieu ou secteur.

Cliquez sur Afficher la liste pour afficher et rechercher des informations.

Zoomez sur la carte pour visualiser clairement l'étendue des épingles. Dans les zones très peuplées, il est fréquent que les épingles soient situées très près les unes des autres, car certaines personnes et organisations peuvent être voisines ou travailler dans le même bâtiment.

Cliquez sur une épingle sur la carte pour obtenir des informations sur la personne ou l'organisation représentée.

AJOUTER MON NIP















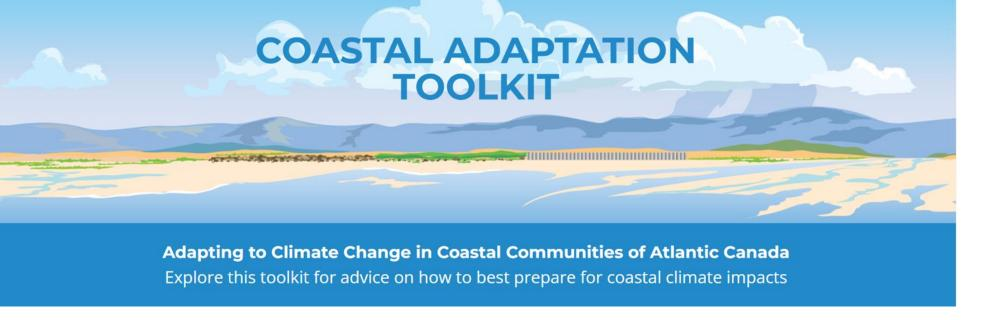




ADAPTATION LIBRARY Bibliothèque D'Adaptation

Do you have resources you think should go here?

Avez-vous des ressources qui, selon vous, devraient figurer ici?



Coastal Adaptation Tool | Outil d'adaptation côtière



atlantique

Explorez cette boîte à outils pour obtenir des conseils sur la meilleure façon de se préparer aux impacts climatiques côtiers